Table of Contents of Citizens' Jury Materials – Tue 31 July

- 1. Welcome
- 2. Public Observer Guidance
- 3. The Jury Questions
- 4. Event information
- 5. Planned Schedule
- 6. Guidelines for Productive Discussion & Asking Good Questions
- 7. Simulation Exercise
- 8. List of witnesses (and presentation title)

Monday

9. Candace Plouffe slides

Tuesday

- 10. Lydney slides
- 11. Coleford slides
- 12. Cinderford slides
- 13. Becky Maclean and Julie Goodenough slides

Wednesday

- 14. Malcolm Oswald slides
- 15. Anna-Marie Daniels slides
- 16. Nigel Gibbons and Neil Troughton slides
- 17. Paul Weiss slides

Thursday

- 18. Caroline Smith and Katie Parker slides
- 19. Hari Sewell slides

General

20. Presenter note-taking sheets

Blank notepaper







(A48

Presenting the Lydney Location

Lydney – the town for the future

.....











3 Community support

2 Ease of access

1 Population - growing



1 Population – growing







Lydney - profile

National rail station

► 24/7 manufacturing

Average Deprivation

► Large dial a ride fleet

► The largest population

Best all weather access



- Vibrant community
- Scenic location harbourside – town parks
- Growing population-Bridge Tolls removed



Forest of Dean District Council Core Strategy







- ► 7.20 "Lydney is the most accessible and has the most potential for change of the four towns in the District. Its role serving the south forest will remain but from an increased service base with improved facilities and greater attractiveness for new investment."
- ▶ 7.21 "The scale of the expansion that is planned in Lydney approximately equals that in the other three towns taken together This is a reflection of the scale of opportunities and also the level of constraints at the other three locations."
- ► 7.22 "The Core Strategy depends on Lydney as the town with the greatest opportunity for change and the scale of new development will reflect this. It is able to offer a range of services including access to the rail network."



Forest of Dean District Council Core Strategy







- ► 7.20 "Lydney is the most accessible and has the most potential for change of the four towns in the District. Its role serving the south forest will remain but from an increased service base with improved facilities and greater attractiveness for new investment."
- ▶ 7.21 "The scale of the expansion that is planned in Lydney approximately equals that in the other three towns taken together This is a reflection of the scale of opportunities and also the level of constraints at the other three locations."
- ➤ 7.22 "The Core Strategy depends on Lydney as the town with the greatest opportunity for change and the scale of new development will reflect this. It is able to offer a range of services including access to the rail network."



The Lydney Neighbourhood Development Plan







- ▶ p39 Support residents of Lydney and the surrounding villages in their desire to attain appropriate healthcare treatment and well-being advice for the 21st century, and to promote the vision that Lydney lends itself to becoming a Healthcare Hub for the area
- ► Identifying suitable sites for a new hospital and Health and Well-being Hub in Lydney.
- ► Continuing to strive to secure financial investment/expertise to meet this objective.

The Lydney Neighbourhood Development Plan

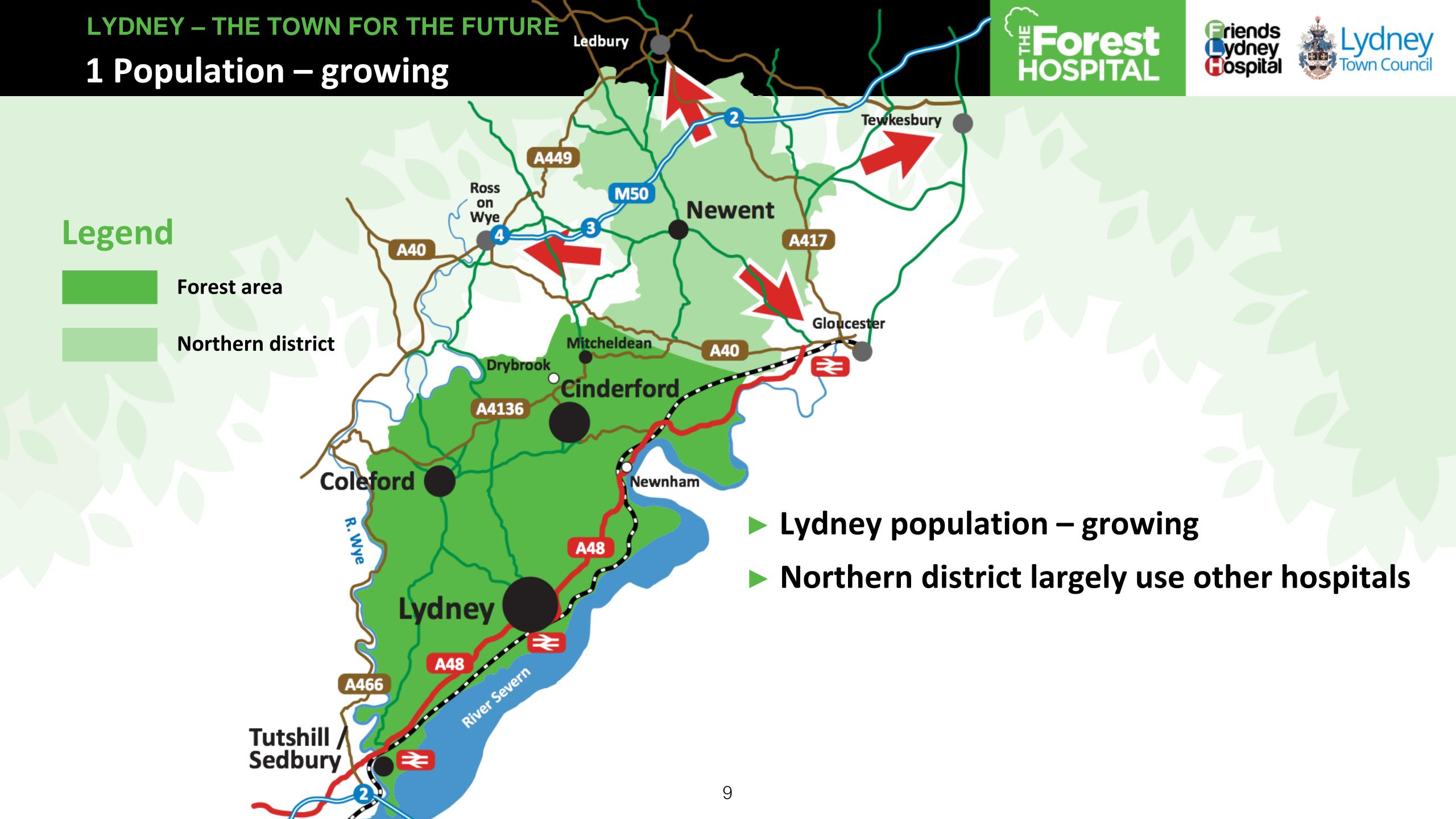






- ► p39 Support residents of Lydney and the surrounding villages in their desire to attain appropriate healthcare treatment and well-being advice for the 21st century, and to promote the vision that Lydney lends itself to becoming a Healthcare Hub for the area
- ► Identifying suitable sites for a new hospital and Health and Well-being Hub in Lydney.
- ➤ Continuing to strive to secure financial investment/expertise to meet this objective.





LYDNEY – THE TOWN FOR THE FUTURE









Cinderford planning permissions

Address	Total	Planning	
Cinderford 52 Ruspidge Rd 2461/11 current 1720/16 Full	8	previous outline pp (lapsed)	
Cinderford 97 St Whites Rd Cinderford Bridge 0125/08	0	not counted	
Cinderford Adj Bristol House 1286/13	6	no progress	
Cinderford Football Club	80	revised application awaited, currently at pre application stage	
Cinderford Northern Quarter HCA Newtown Road	50	not in AP area application awaited from HCA	
Cinderford Northern Quarter, HCA 0663/14	200	not in AP area application awaited main access due to be complete 9/17	
Cinderford Railway Tavern Station Street 0509/16ful and discon	10	site within allocation valid permission for conversion	
Cinderford St Whites Farm 0558/11	48	site being marketed	
Cinderford St Whites Rd Peacock Lane Ruspidge 0678/13	3	under construction	
Cinderford Station St Cannop Foundry 0539/08	30	site available - plan allocation	
Cinderford Station St former Listers (Rothdean) 1590/04	100	site available - plan allocation	
Cinderford Station St Turley Ct and Wilce land 0885/10	20	site available - plan allocation	
Cinderford Valley Road a	45	allocation, current preapp re related employment and housing	
Cinderford Sneyd Wood Rd	18	proposed MM allocation early pre application stage	

Cinderford 61 in build

620 in total

LYDNEY – THE TOWN FOR THE FUTURE

1 Population – growing







Coleford planning permissions

Address	Total	Planning	
Coleford Dukes travel Berry Hill new approved scheme 1002/17	7	under construction	
Coleford Kings Head	12	allocated in plan preliminary work under way	
Coleford Lawnstone Hse 0067/18	12	current application controlled by FoDDC	
Coleford Newland St former WCs 0285/16	8	site to be sold by auction 8/17, has permission for new build	
Coleford Owen Farm 1167/13	42	final phase u/c units almost complete May 2018	
Coleford Poolway Farm	140	part AP and 2005 LP allocation promoted through AP examination- and MM delivery as IF to 2020/21	
Coleford Milkwall Ellwood Rd	48	proposed MM at AP pre application stage	
Coleford Kings Meade addition	48	proposed MM at AP pre application stage	
Coleford North Road Worcester Walk	70	proposed MM at AP pre application stage	
Cinderford Tufthorn Avenue P0912/16 current	65	current application - decision pending 65 dwellings proposed MM allocation	

Coleford 61 in build

594 in total

1 Population – growing





Lydney planning permissions

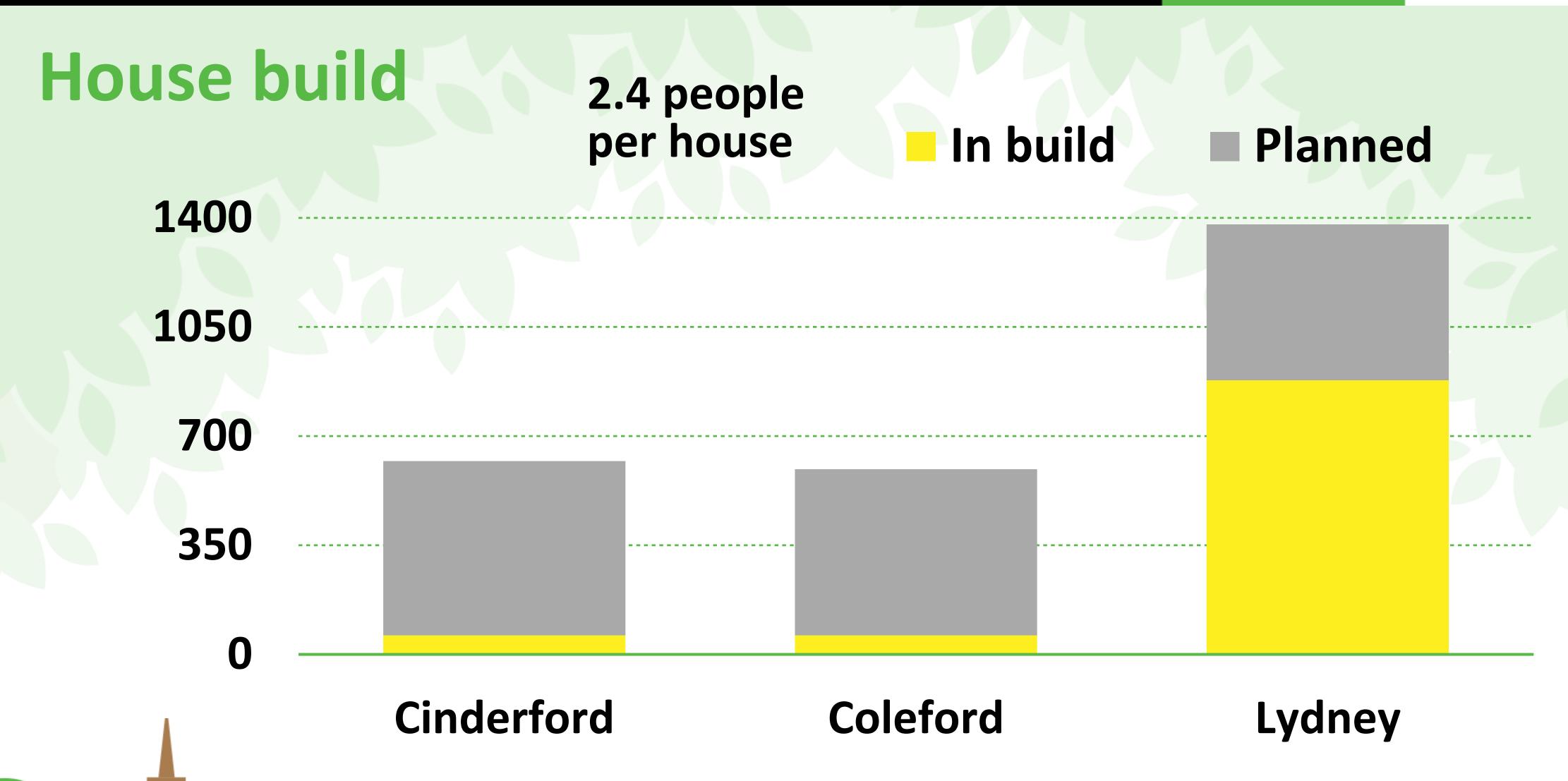
Address	Total	Planning	
Lydney Cross Hands Highfield Hill 1105/14	20	no progress following OL permission	
Lydney East Liddington land	40	allocated but no development assumed within 5 yrs no current application	
Lydney East MMC (not Emp land site) 0201/15 resolution	305	resolution to grant full permission AP and 2005 LP allocated site	
Lydney East Phase A (RHL site) 0412/13 new o/l 0745/18	200	allocated and with outline consent and revised application	
Lydney East Phase B (RHL site) 0361/15 Redrow 0076/17	125	under construction	
Lydney east Phase B (Bellway) 0835/17	90	groundwork commenced, Res matters approved 9/17	
Lydney east Phase B remainder	225	allocated site, spine road part complete OL consent for development	
Lydney Highfield Rd rear T & T 1829/13 current full app 0108/17	166	site under construction	
Lydney Holms Farm 1325/06, 1889/15	28	allocation 2005 LP and AP, current application pending consideration	
Lydney Augustus Way Allaston 1111/14, 1284/13	180	part proposed as MM, site for up to 200 has permission (appeal)	

Lydney 879 in build	1379 in total
Coleford 61 in build	594 in total
Cinderford 61 in build	620 in total

1 Population – growing





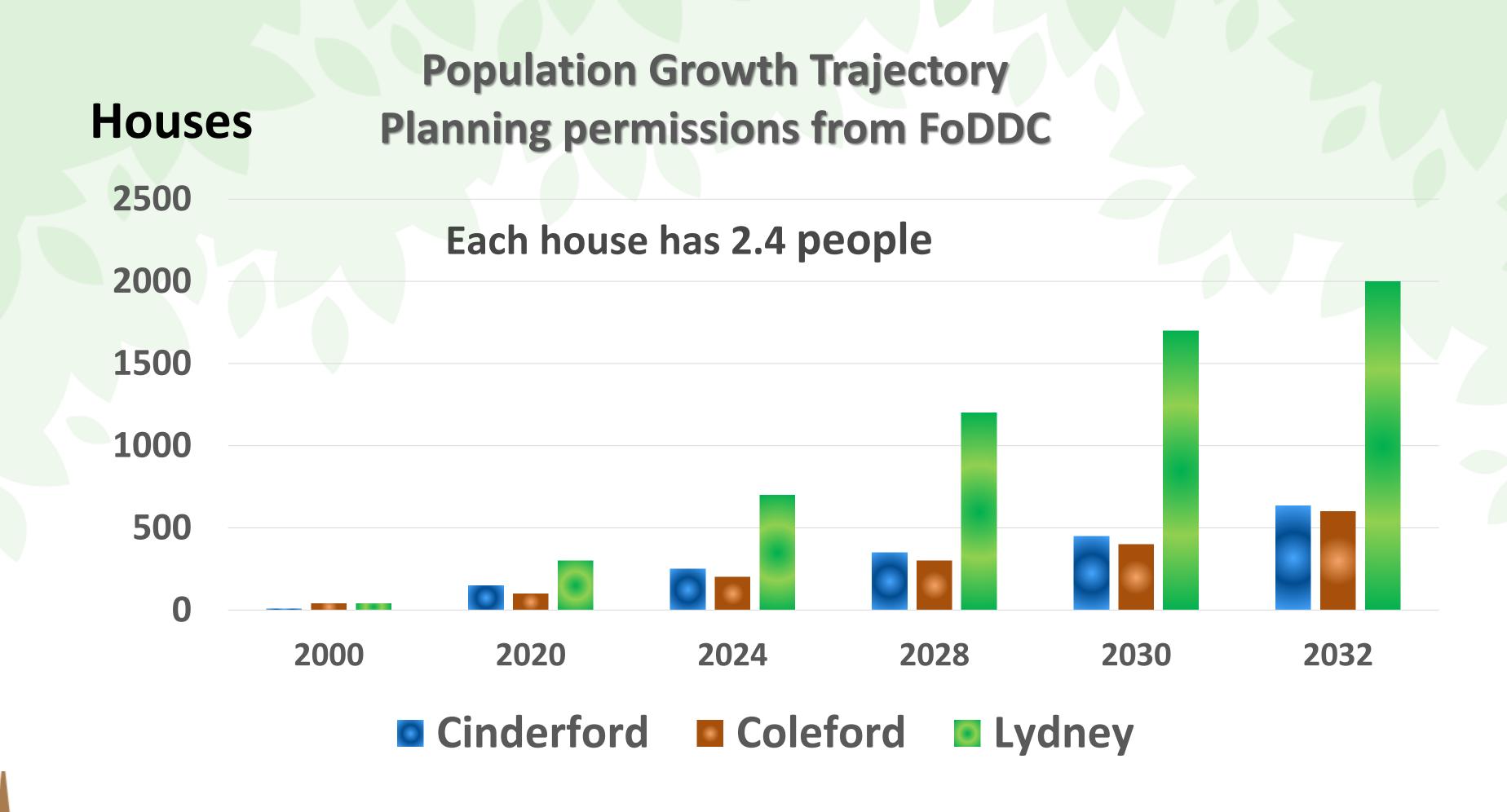


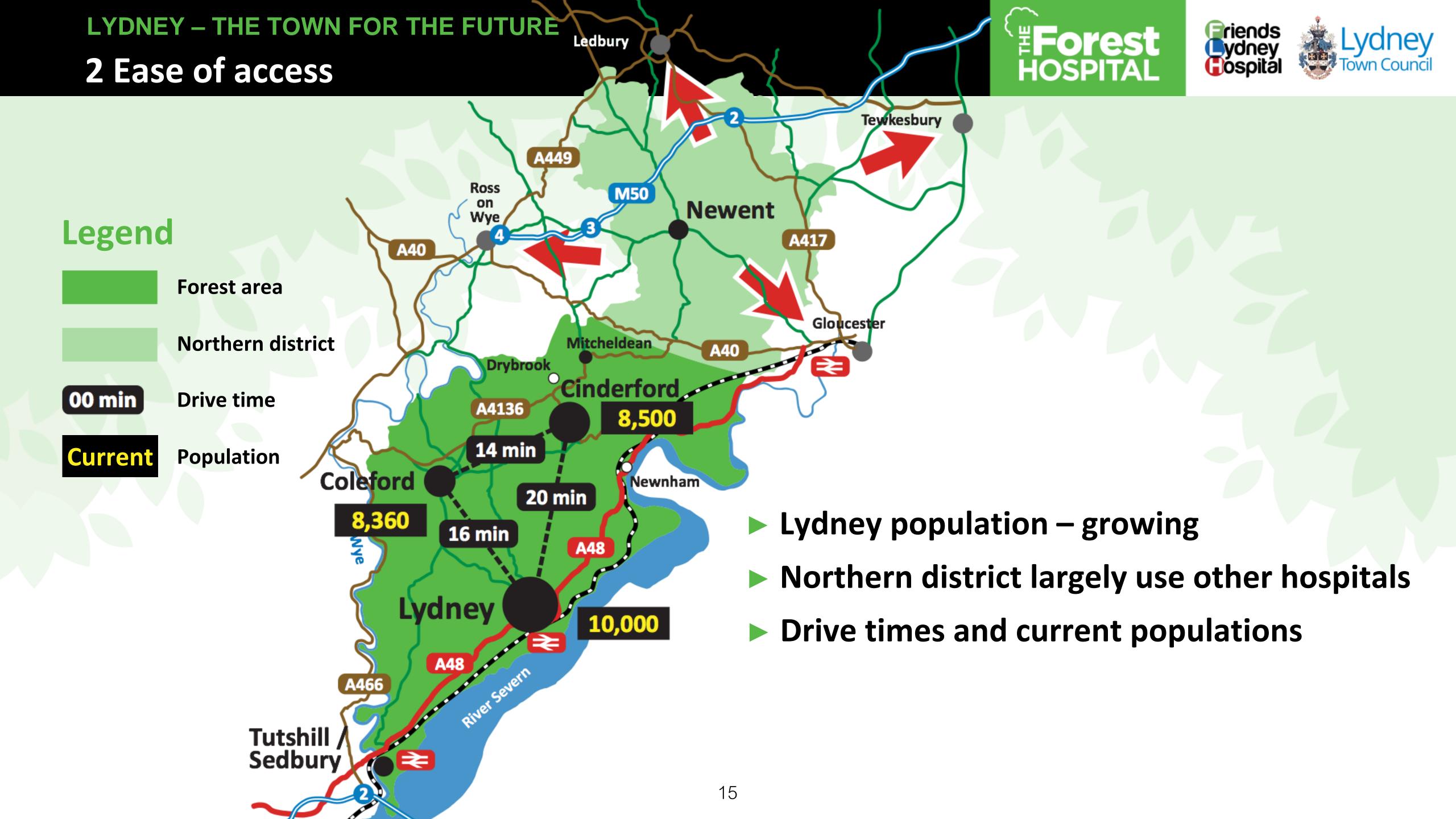


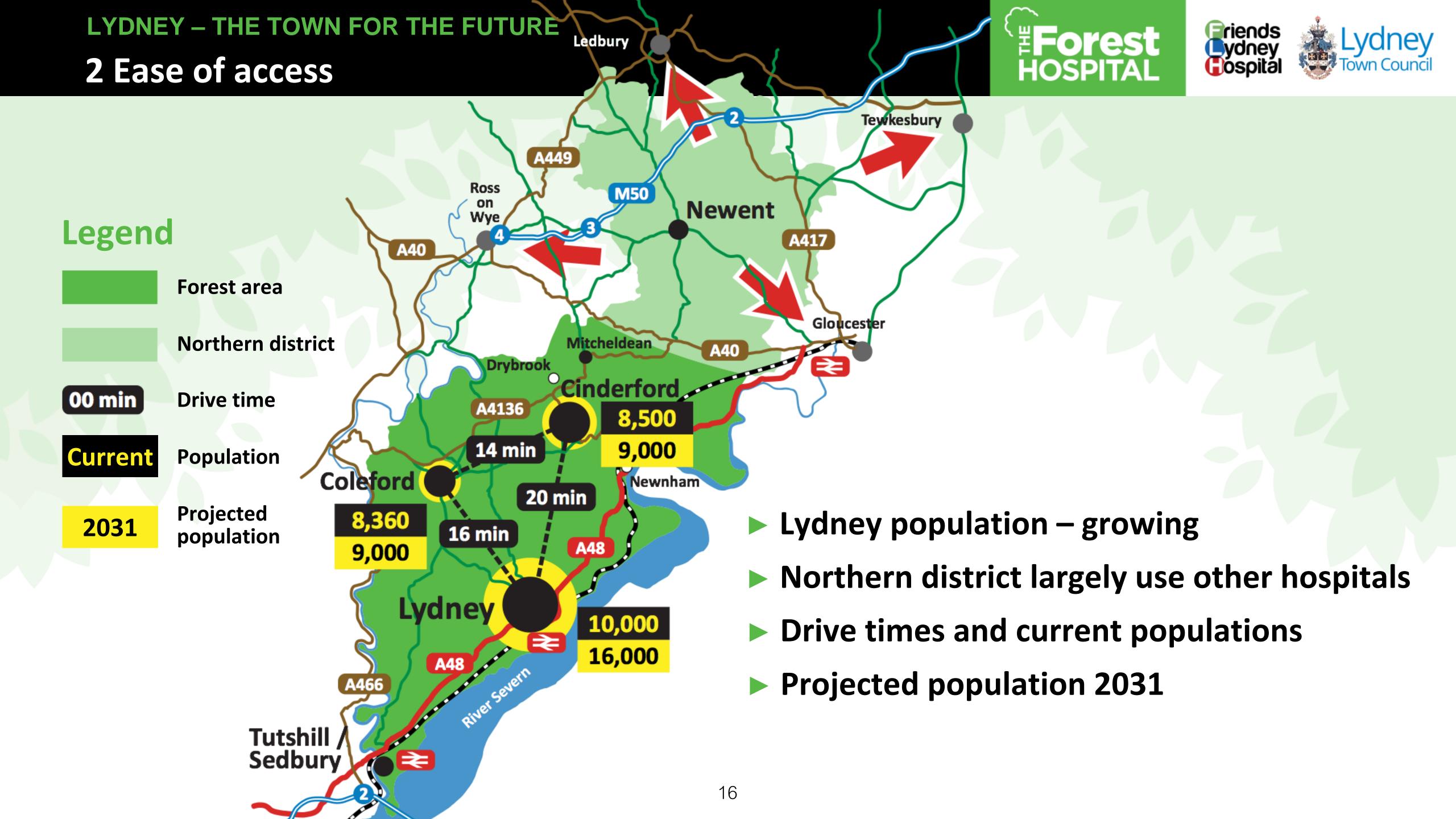


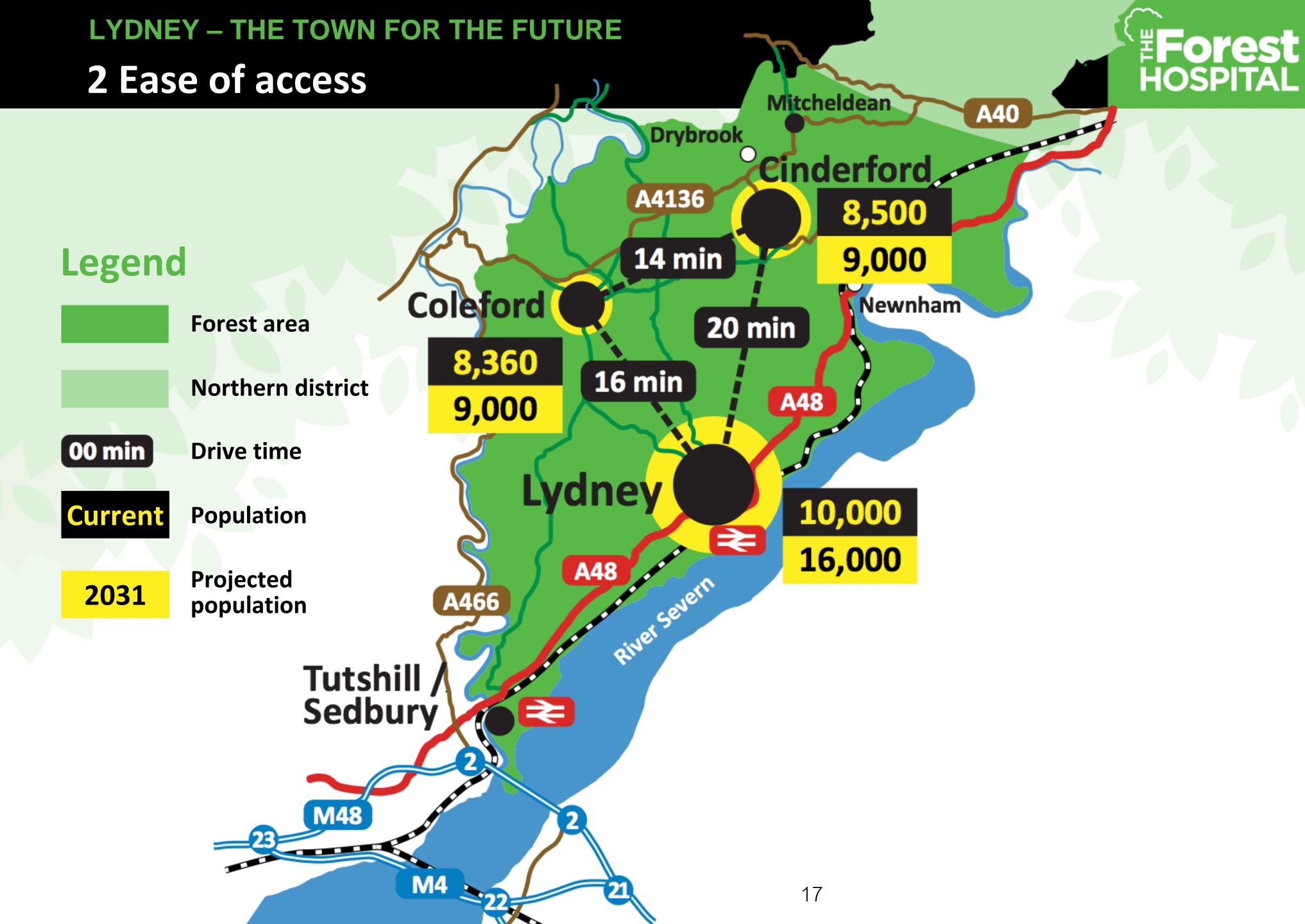














2 Ease of access







Estimated 'Patient Miles' to be travelled depending on location

Location	Cinderford	Coleford	Lydney	Patient Miles
Cindorford		8,360 x 6.5	10,000 x 9.3	147,360
Cinderford		9,000 x 6.5	16,000x9.3	207,300
Coleford	8,500 x 6.5		10,000 x 7.6	131,250
	9,000 x 6.5		16,000 x 7.6	180,100
Lydney	8,500 x 9.3	8,360 x 7.6		142,586
	9.000 x 9.3	9,000 x 7.6		152,100

Current

2031

Patient miles based on current populations
Patient miles based on projection to 2031







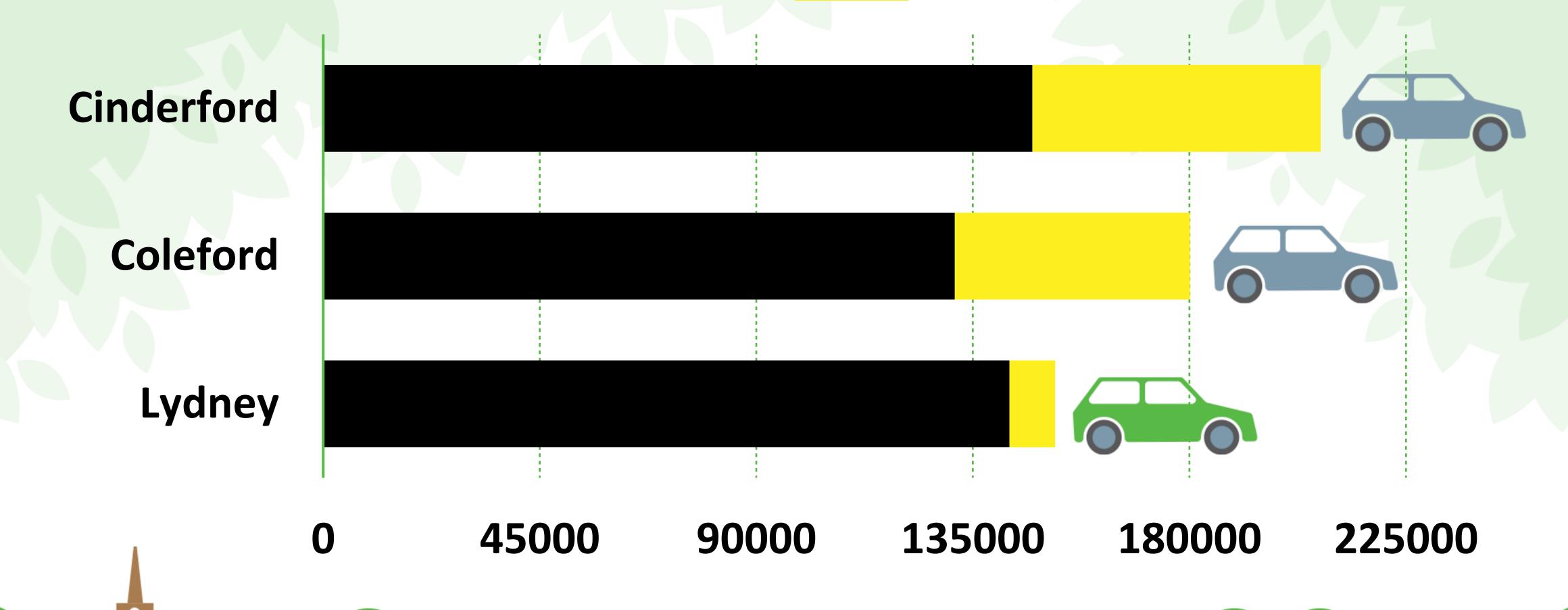


(A48

Estimated patient miles



Patient miles based on current populations
Patient miles based on projection to 2031



LYDNEY – THE TOWN FOR THE FUTURE

2 Ease of access







Legend

K

Major site with planning permission



Housing allocation



Employment allocation



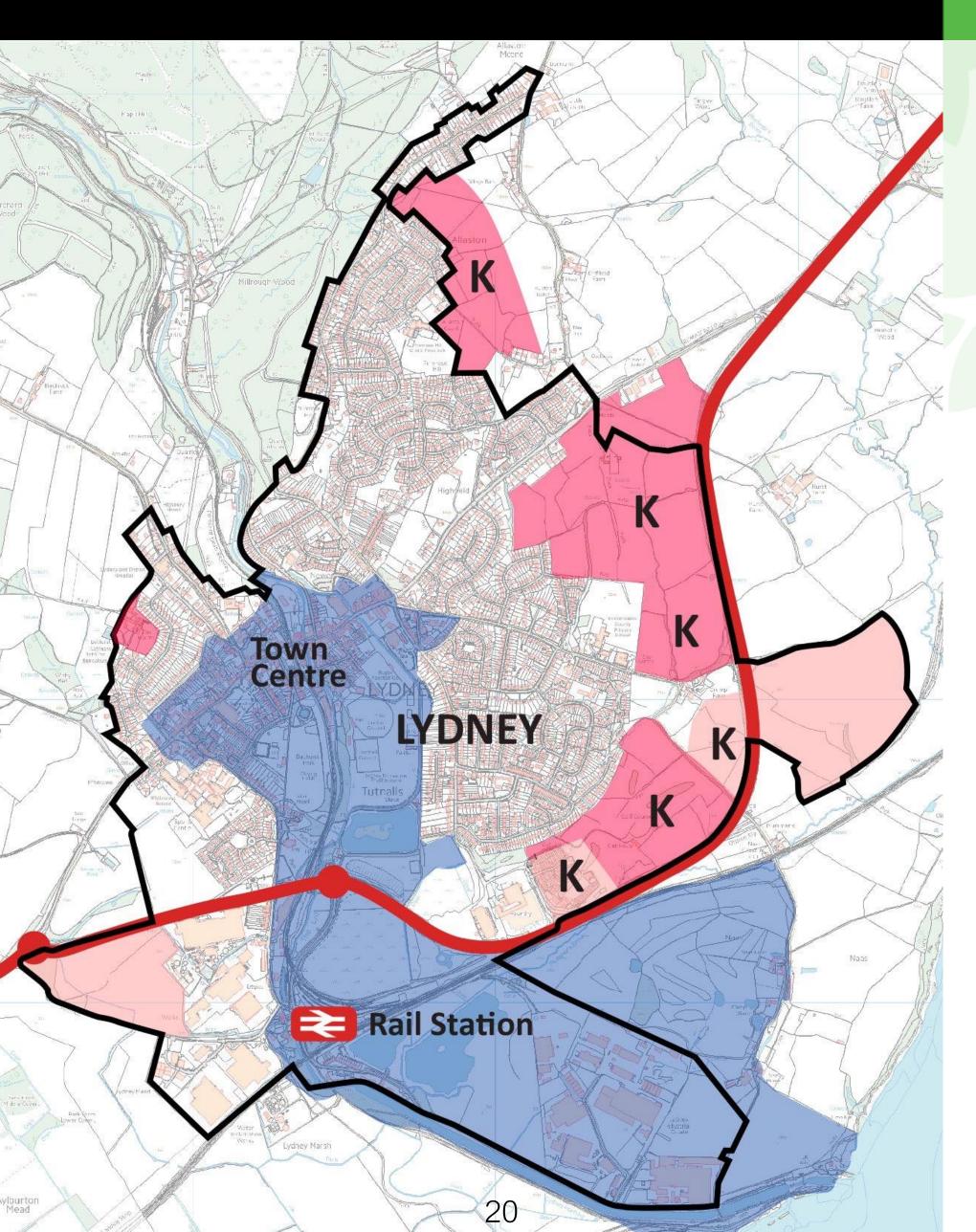
Lydney Area Action Plan Boundary



Defined settlement boundary



Class 1 A road









Doctor Helen Tucker

Chairman of Community hospitals association



From our experience, it can be difficult to establish a new Community Hospital in a town that has never had one before.

Some of the new Community hospitals in new areas do not have the benefit of a 'Friends of the Hospital' group, and there are few volunteers. There have also been difficulties in engaging with local GPs, who have never had a community hospital as part of their practice service or workload before.

So there are significant benefits in providing continuity and retaining the community hospital within the town











Sydney Cospital













The community has been supporting Lydney Hospital



















Who are the Friends?

Contributions to hospital activities and staff events

Trustees,
Committee,
Executive
Committee

Fund Raising

Procurement of equipment not available under NHS funding

Support for Lydney Hospital

Trust Deed defines the role as support for Lydney Hospital

Communications with the local community

Links with the NHS Trust



LYDNEY – THE TOWN FOR THE FUTURE

3 Community support







Examples of the items purchased

over the past 3 years





Motomed £4,880 X-ray £120,000











Legacies

Christmas stall

Annual fête

Investments

Donations

Assets of approx. £1.5m

Full details are available on the Charity Commission website





#Forest HOSPITAL





4 Future developments





Assist NHS to achieve smooth transfer to the new hospital at Lydney

Better facilities and services for all Forest residents







Lydney first



First for population

First for access

First for community support









Doctor's opinion





I believe a Community Hospital is part of the Community. It needs and survives only with long term, organised, community support. Lydney has a track record of substantial, long term support through the Friends, the Town and the Practices – it makes sense to site it in Lydney.









A Medical view



Good access for:

- Emergency services
- Acute care
- Staff recruitment
- Staff retention
- Consultants for Outpatients
- ► All weather and rail
- **▶** Community and medical support













Lydney's solid foundations will build a strong new forest community hospital

- co-location, room for expansion, large sites with car parking, Glos 2050 -Lydney Sharpness M5 link 6,000 houses?
- ► Folh unique support and legacy
- ► For patients, staff, emergency services, direct rail to South Wales and Gloucester, A48 trunk road, all weather access
- Largest population, highest growth, least patients miles



LYDNEY – THE TOWN FOR THE FUTURE

Summary







FoDDC Core Strategy states Lydney is :-

- "....Key to the development of the Forest District...
- "....Most accessible town.."
- "....Planned expansion equals other towns together.."

New Forest Hospital is for the Future

Lydney location with Road and Rail will enable

- least patient miles
- Reliable access for patients, staff and blue light services
- opportunity to co-locate and expand services

Existing Tradition of Support from well established "Friends"

Remember

Lydney 111





THE location of a new community hospital for the Forest of Dean...

COLEFORD



•

Figure 1

COLEFORD GROWTH AND POPULATION



COLEFORD has completed and submitted our Neighbourhood Development Plan (NDP): under examination as at June 2018

Key points in terms of growth

Growth allocated for 1049 households

(not 650 as in FoDDC Core Strategy)

Agreed with Coleford employment sites as in FoDDC Allocations Plan

Included policies for growth, improved infrastructure

	†† *† * †		1.9x	
	2014 (latest population estimate)	Growth of households to 2016-2026 in NDP	Growth of population based on 1.9 per household	Estimated 2026 population
COLEFORD	8730	1049	2025	10755
Surrounding parishes which use COLEFORD CENTRE	8017	(English Bicknor, Hewelsfield, Lydbrook, Newland, St Briavels, Staunton, Berry Hill part of West Dean)		
	16,747			





Figure 2

IN TERMS OF HEALTH AND WELLBEING

www.colefordtownplan.com



COLEFORD is a key priority in Gloucestershire NHS sustainability and transformation plan

COLEFORD has above the England average in all 11 health categories of deprivation, particularly

Caring, especially unpaid care

Work limiting and long term illness

Obesity

The consultation responses to NDP in both 2016 and 2017 focused on being a green place and improved health infrastructure

Hence the following policies are relevant

Policy CC3 Local Green Spaces

Policy CNE1 Protecting and Enhancing Local Landscape Character

Policy CNE2 Green Ring

Policy CNE3 Green Infrastructure

and especially

Policy CITPA3 Local infrastructure for health and wellbeing

Figure 3 POLICY CITPA3 LOCAL INFRASTRUCTURE FOR HEALTH

AND WELLBEING

Starts with the location criteria for the already agreed larger or replacement health centre:

increased GP premises, possibly with capacity for minor surgery and more out-patient services within a five year projection (2017).

Then continues

Should the agreed new Forest of Dean Hospital be located in Coleford, then the NDP would support a suitable site in Coleford which follows these criteria:

- One site covering up to 2 hectares in size
- Accessible: for patient & staff car parking, public transport and appropriate disability access
- **■** Within the development boundary
- With a possibility of linking the primary care centre with such potential hospital site in Coleford







Figure 4 A GREEN PLACE FOR A HOSPITAL

with the NHS and identified suitable sites in areas where the landscape will provide pleasant surrounds to the new hospital.

Existing Urban land

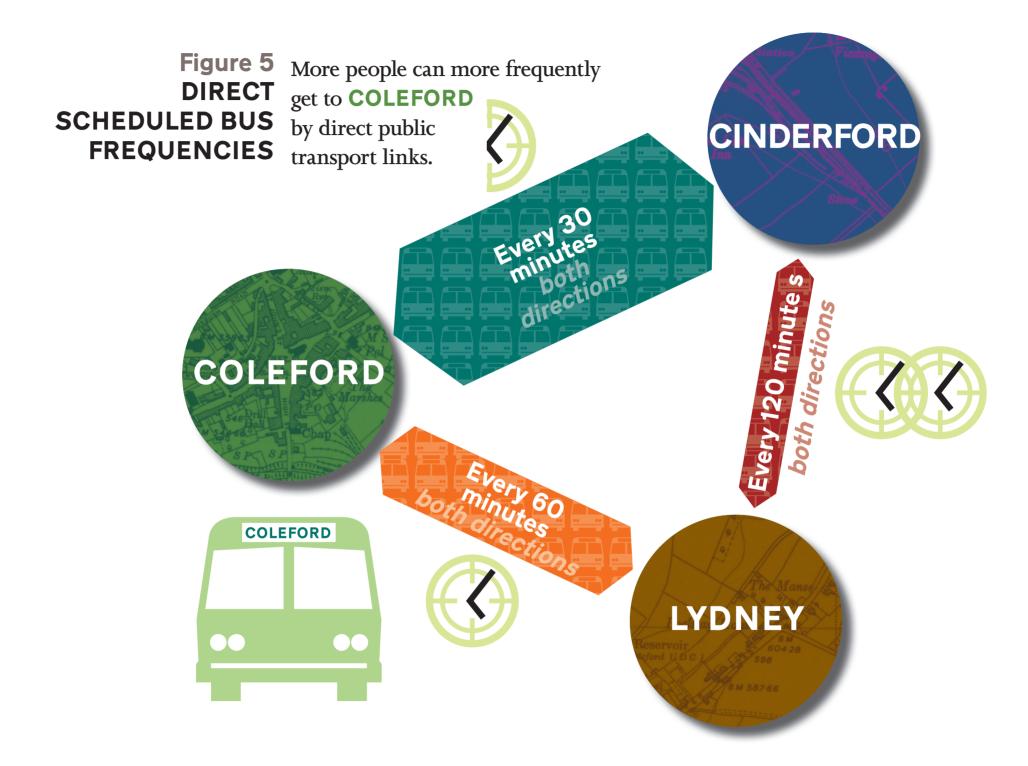
Local Green Space and Green Ring

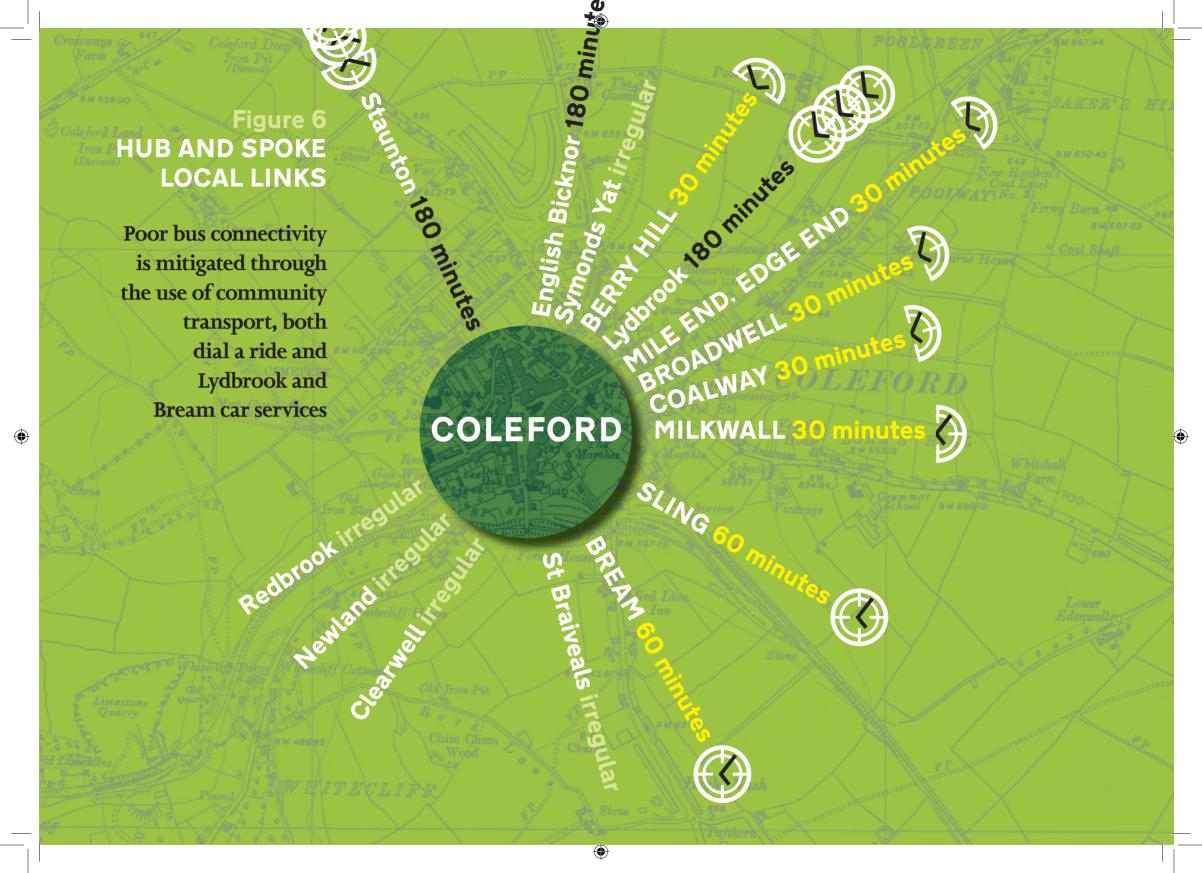
Coleford Parish and NDP boundary













COMMUNITY SUPPORT:

- During the initial consultation on the proposed new community hospital for the Forest of Dean COLEFORD area responders (GL16) was the only one of the three locations to support the proposal by a majority (54%).
- Given that COLEFORD is not a current hospital location there are no active groups campaigning against this proposal and a location choice of COLEFORD is likely to be met by strong community support as evidenced above.
- COLEFORD's neighbouring parishes either directly support COLEFORD as the location for the new community hospital or indirectly support it stating their most important criteria for location as 'well connected by public transport' (English Bicknor and Lydbrook).
- During the last round of Neighbourhood Development Plan consultation (Regulation 16) there were no representations against CTTPA3 which includes the statement of support for the new community hospital and the criteria for selecting a suitable site.










IN SUMMARY:

- In the first round of consultation 54% of the 293 responders' from GL16 supported a new single community hospital for the Forest of Dean (Cinderford and Lydney were both 47%)
- **COLEFORD** is the home of the Great Oaks Hospice that serves the Forest of Dean
- COLEFORD's population is set to grow by approximately **23%** (2014-2026 estimate) with the emerging Allocations Plan which is supported by the emerging Neighbourhood Development Plan.
- as a hospital location than the other two Forest towns.
- COLEFORD has an emerging Neighbourhood Development Plan (currently at examination stage) that supports the town as a location for the new community hospital.
- There are identified sites in the COLEFORD area that are available and have the potential to provide pleasant surroundings for a new hospital.







Cinderford Heart of the Forest

Why the new community hospital should be located in Cinderford

Chris Witham - Chair of Cinderford Town Council www.cinderfordtowncouncil.gov.uk

Why we're here

- "The NHS is accountable to the public, communities and patients that it serves" - NHS Principle #7
- Full support of The League Of Friends Of The Dilke Hospital



What we'll cover

- 5 important factors
- Why these factors matter
- Why Cinderford is the best choice for these factors



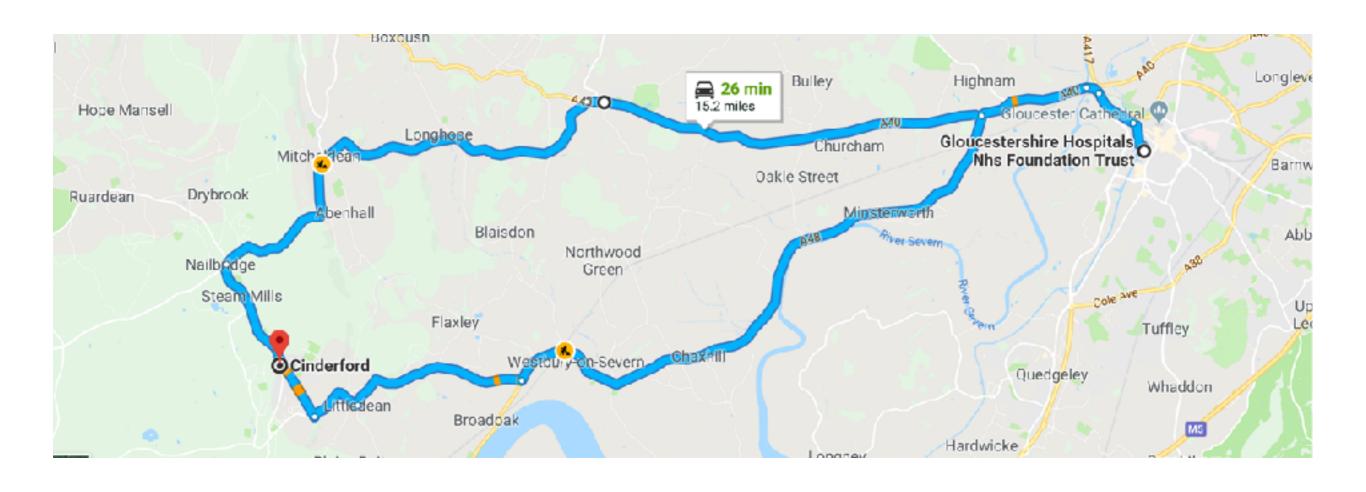
"The NHS provides a comprehensive service available to all" - NHS Principle #1



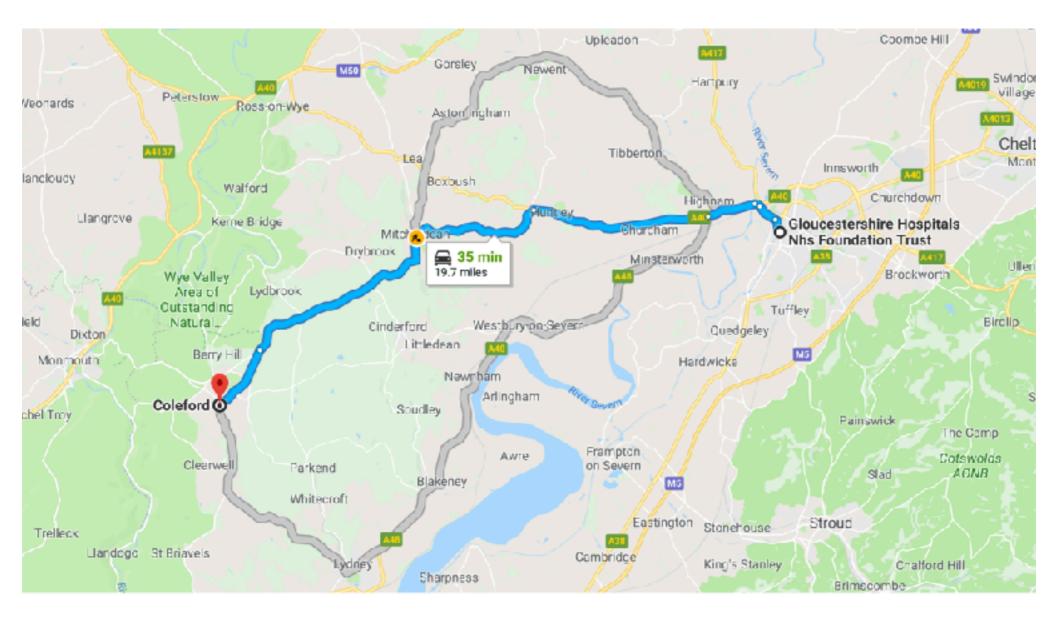
Why does this matter?

- The ability to transfer patients to and from Gloucestershire Hospitals NHS Foundation Trust
- Ability to maintain a service in the event of primary route closure (A40 or A48)
- Easily accessible to patients, visitors and staff

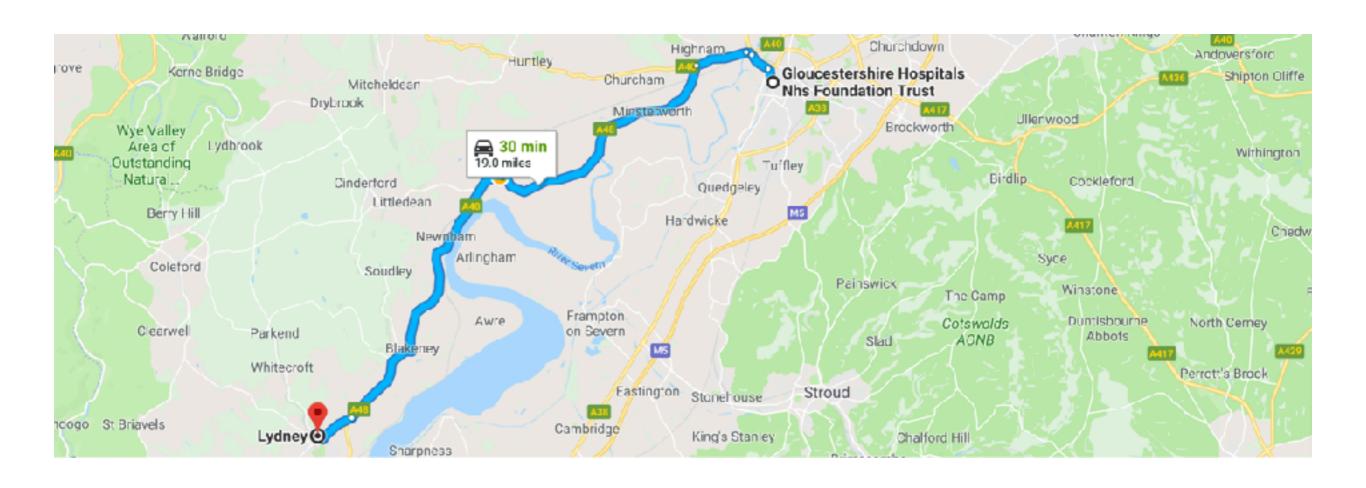














Why is Cinderford best placed?

- Short journey time by either the A40 or A48 ~25 minutes
- Coleford and Lydney are only served by one main route and have diversion routes around 44 minutes



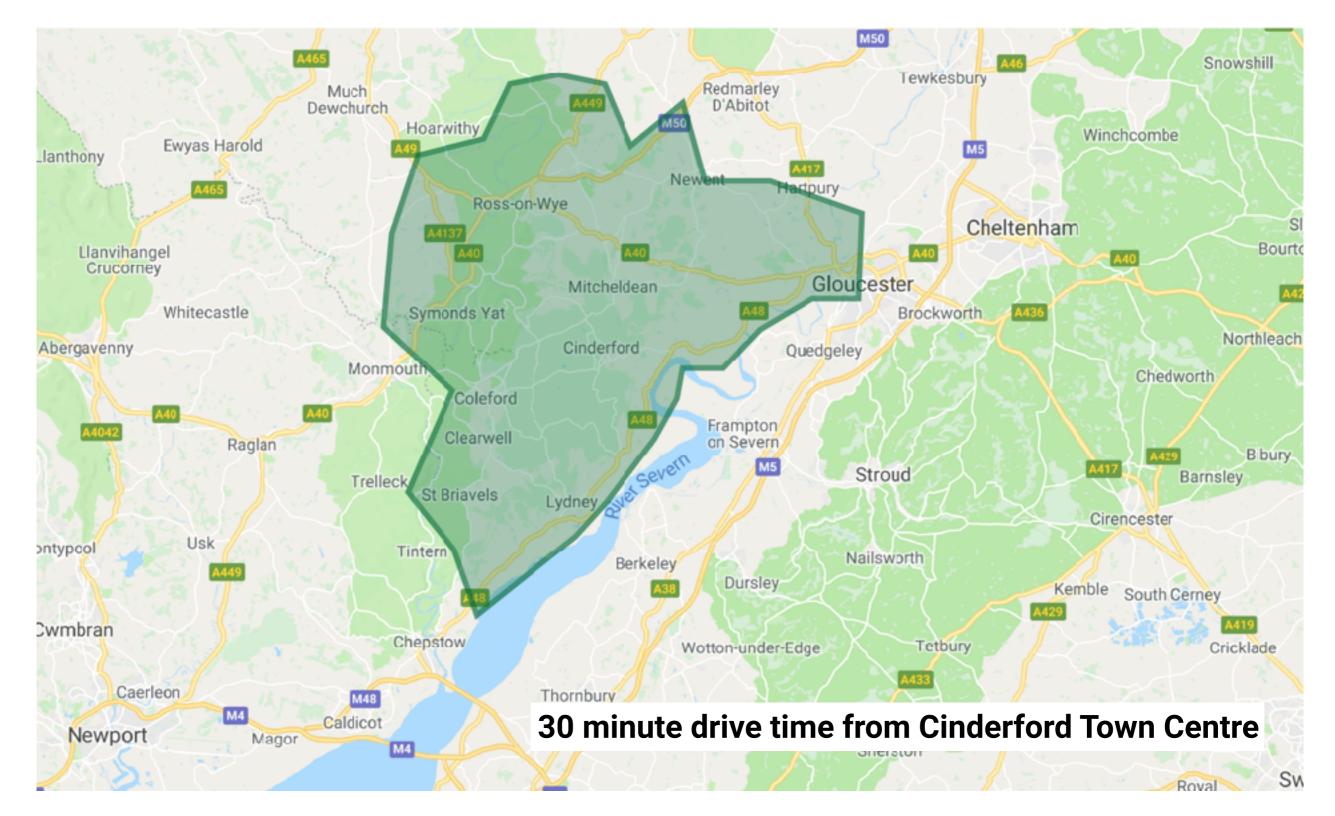
"Access to NHS services is based on clinical need, not an individual's ability to pay" - NHS Principle #2

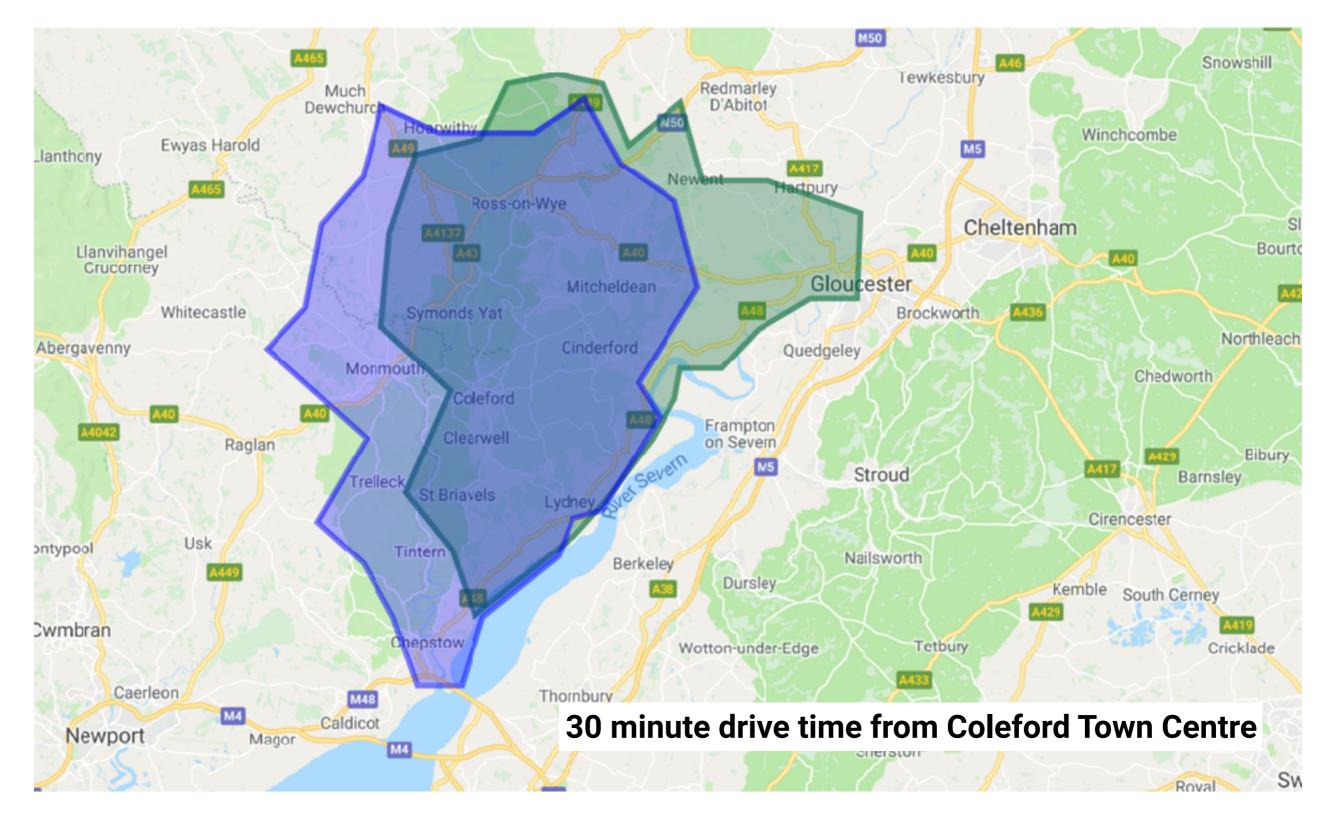


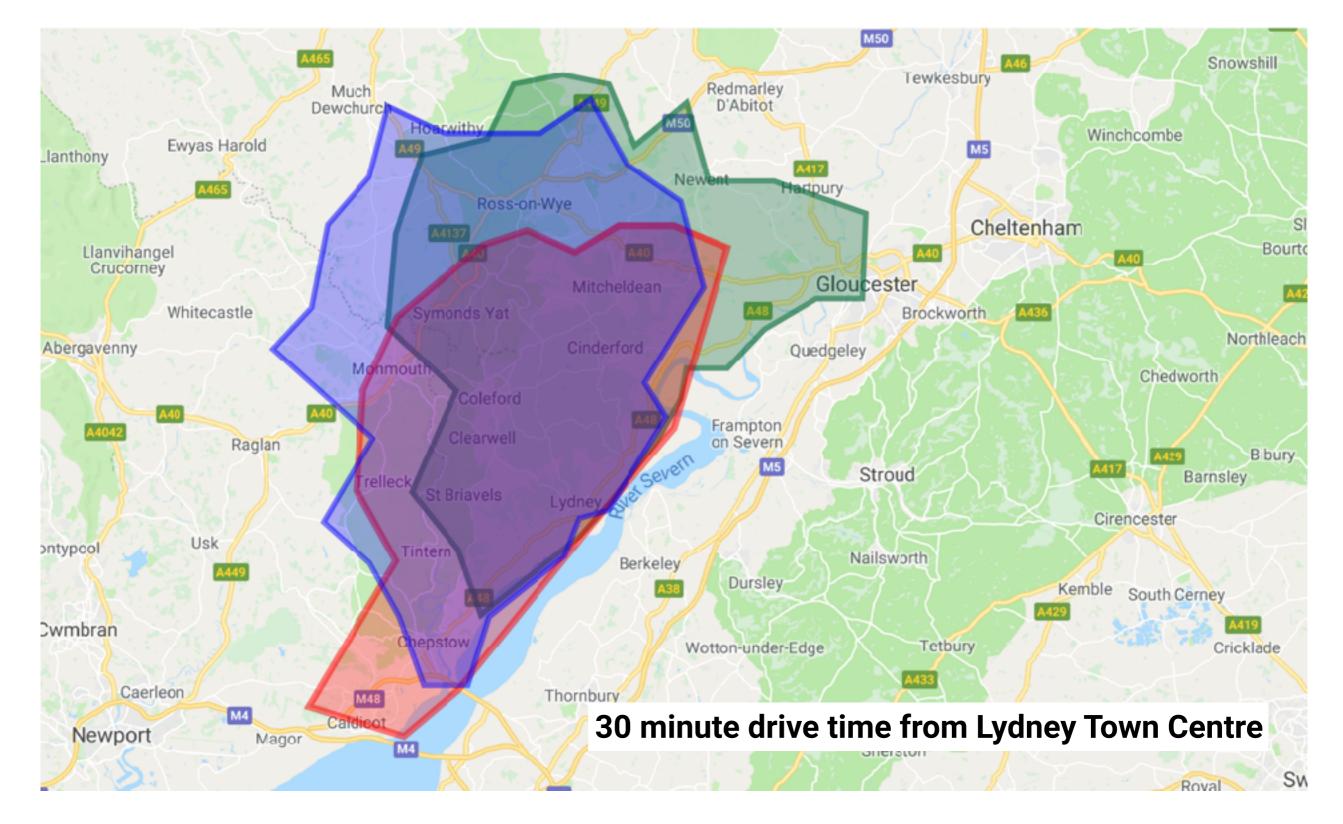
Why does this matter?

- NHS services are free of charge
- People should not be excluded from accessing healthcare due to financial restrictions



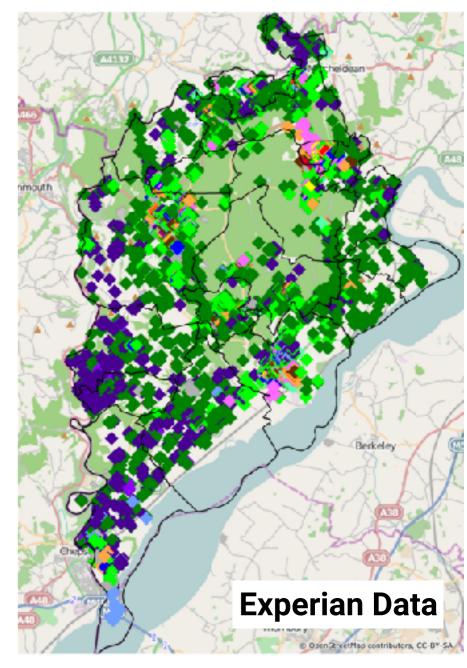







Why is Cinderford best placed?

- Residents in the south of the district are more likely to have the means to travel to Cinderford
- Cinderford residents may struggle more to travel further afield



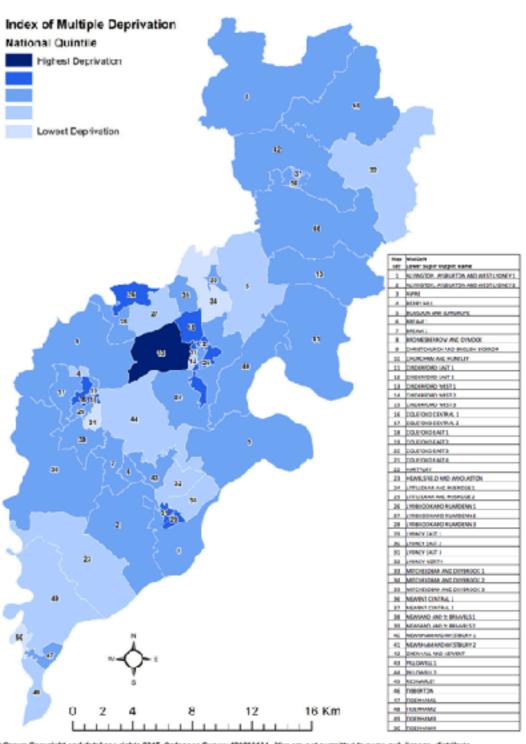


Why is Cinderford best placed?

- Highest areas of deprivation centre around Cinderford
- Cinderford is easily accessed from Newent and the Northern areas of the Forest of Dean District



Heart of the Forest Supported by The League Of Friends Of T www.cinderfordtowncouncil.gov.uk




DiCrown Copyright and database rights 2015, Ordrance Survey 100019134. You are not permitted to copy, sub-licease, distribute or sell any of this data to third parties in any form.

3. Multi Agency Support

"The NHS works across organisational boundaries and in partnership with other organisations in the interest of patients, local communities and the wider population."

- NHS Principle #5



3. Multi Agency Support

Why does it matter?

- "The NHS is committed to working jointly with other local authority services, other public sector organisations and a wide range of private and voluntary sector organisations to provide and deliver improvements in health and wellbeing." -NHS Constitution
- Wellbeing is more than just 'healthcare' social care and a holistic approach is required




3. Multi Agency Support

Why is Cinderford best placed?

- Only town council to sign up to Forest of Dean Dementia Action Alliance
- Developed disabled toilet facilities and aim to open a Changing Places Toilet in 2018
- Cinderford Health & Wellbeing project
- Forest Voluntary Action Forum FVAF



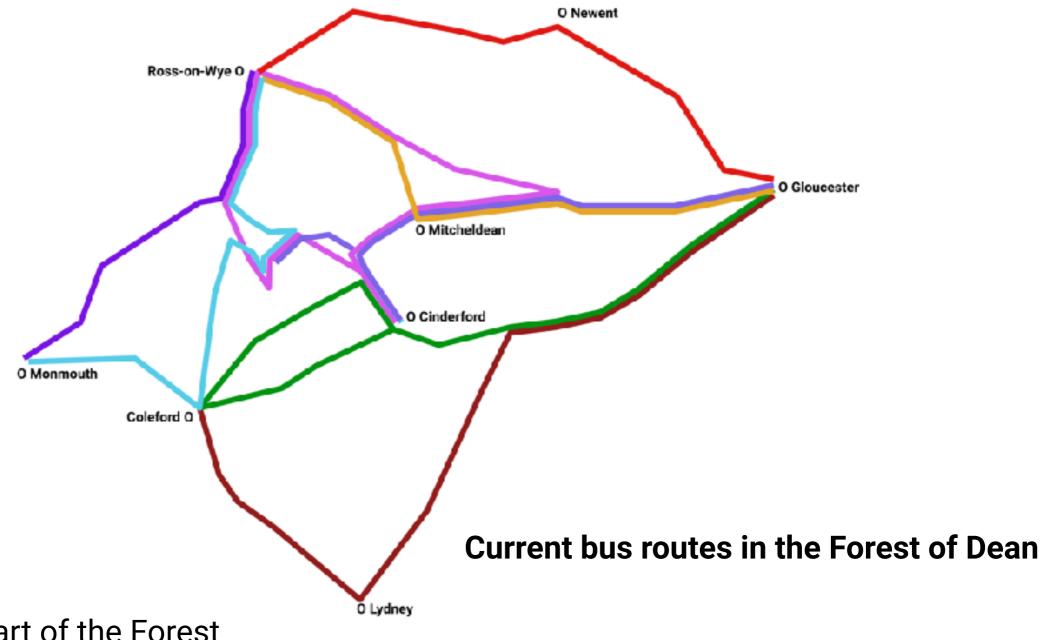
"The NHS is committed to providing best value for taxpayers' money and the most effective, fair and sustainable use of finite resources." - NHS Principle #6



Why does it matter?

- Total cost of providing services
- Patients, visitors and staff need easy access to the new hospital







Why is Cinderford best placed?

- Natural, existing hub for bus routes throughout the Forest of Dean District
- Northern Quarter development offers a great opportunity to reconsider transport networks and create a stronger hub in Cinderford



5. Heritage

"The NHS aspires to put patients at the heart of everything it does" - NHS Principle #4



5. Heritage

Why does it matter?

- "NHS services must reflect, and should be coordinated around and tailored to, the needs and preferences of patients, their families and their carers." - NHS Constitution
- Holistic approach to wellbeing
- Birth rites
- End of life care dying well



5. Heritage

Why is Cinderford best placed?

- 95 years at the Dilke hospital site
- "Like being at home even when you're not"
- Heart of the Forest




Recap

- 1. Ease of Access
- 2. Available to All
- 3. Multi Agency Support
- 4. Transport Links
- 5. Heritage



Recap

- 5 important factors
- 5 reasons why these factors are important
- 5 reasons why Cinderford is the best site for the new Community Hospital






Heart of the Forest Thank you

Cinderford Town Council believes the new hospital would be best placed in Cinderford

Chris Witham - Chair of Cinderford Town Council www.cinderfordtowncouncil.gov.uk





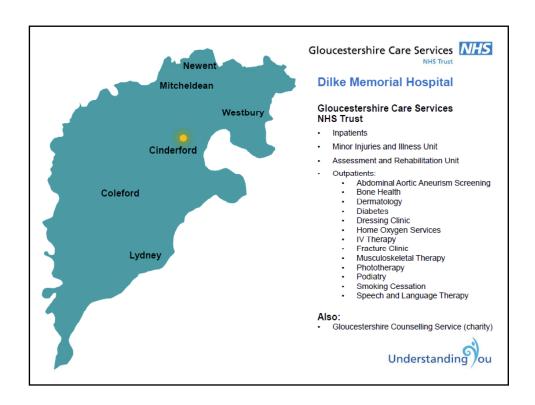
Services provided in our Community Hospitals in the Forest of Dean

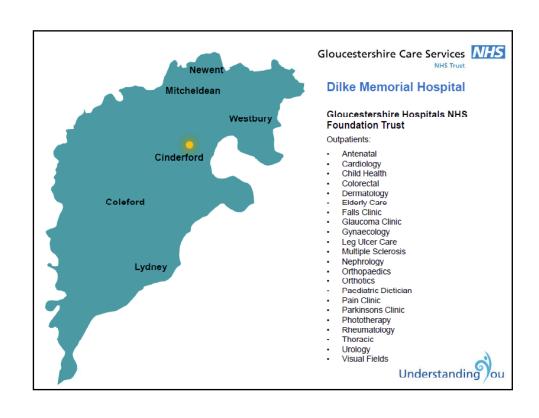


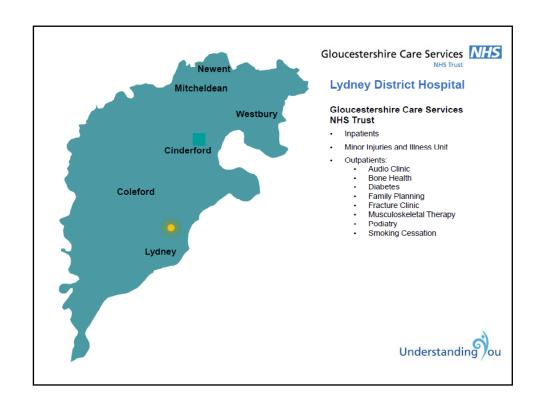


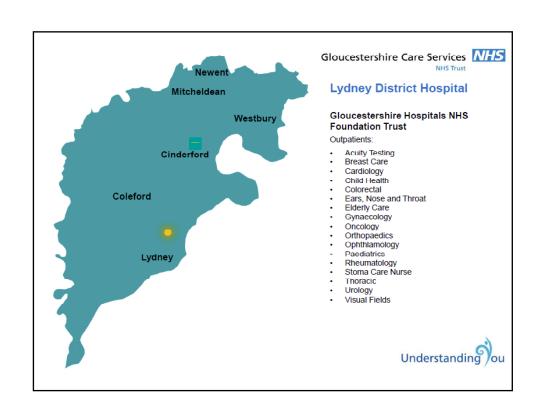
- Inpatient beds
- Urgent Care
- Ambulatory Care











Activity Overview



Activity summary for the Forest locality in a community setting:

Type of Activity	Approximate Activity Total*:
Outpatients provided by Gloucestershire Hospitals NHS Foundation Trust (GHFT) at the Dilke and Lydney	11,027
Outpatients provided by Gloucestershire Care Services at Dilke and Lydney (excludes therapies)	7,087
Forest Residents Admissions to the Dilke and Lydney	327
Forest Residents Admissions to other community hospitals	13
Minor Injuries Units	18,162

 * the activity data that formed the basis of the review is from 2014/15 for outpatients and from 2016/17 for inpatients and MiiU

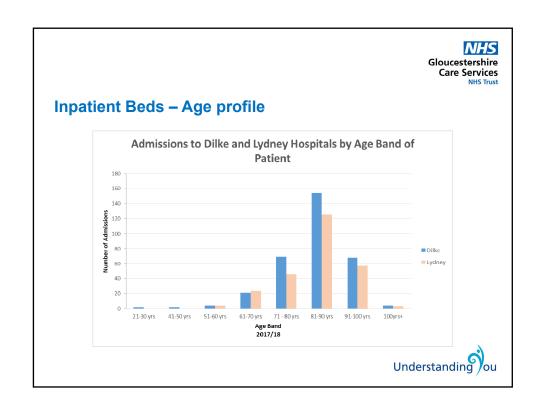


Inpatient Beds



- Approximately 80% of our admissions come from neighbouring acute hospitals with 20% being admitted directly from the community
- Typically on any day 19 or 20 Forest of Dean residents are in a community hospital bed in Gloucestershire (there are 47 beds in Dilke and Lydney)
- Of the patients who live in the Forest of Dean, patients in central Forest predominantly go to Dilke, and patients in south Forest predominantly go to Lydney
- · Patients are admitted for:
 - > Sub acute care
 - > Rehabilitation
 - > End of life care







Ambulatory Care

- Outpatient Clinics
- Physiotherapy
- Occupational Therapy
- Children's Therapy
- X-ray
- Ultrasound

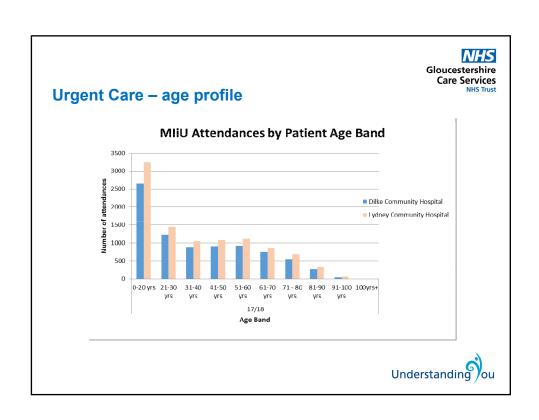


Urgent Care



- Minor Injury and Illness Units
- Emergency Care Practitioner led (nurses and paramedics with advanced skills)
- · Patients can be seen and treated for:
 - > Sprains
 - ➤ Simple fractures
 - > Simple wounds that may need stitching
 - ➤ Minor burns
 - > Minor illness earache, sore throat etc
 - ➤ Skin problems rashes, bites, stings
 - > Eye conditions including foreign bodies





The future....



- There is a clear commitment that services currently provided in the community hospitals in the Forest of Dean will continue to be provided in the new hospital (Inpatient beds, Urgent Care and Ambulatory Care)
- The hospital will be flexible to meet the changing needs of the local population and changes in the way healthcare services are provided. For example, one of the biggest areas of day case activity for Forest residents is endoscopy, which is not currently provided in the Forest; the new hospital could provide an endoscopy suite
- We will explore opportunities to include flexible spaces for community teams to be able to work together in one base, and potentially have a community hub available for use by Forest residents/voluntary groups



Thank You

Any Questions?



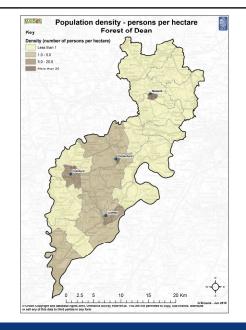
Forest of Dean Citizens Jury Who are the patients?

31st July 2018 Dr Rebecca Maclean, Consultant in Public Health



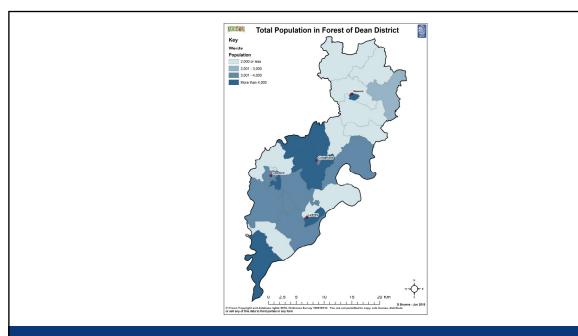
Where do people live?





 Population density is highest around the towns







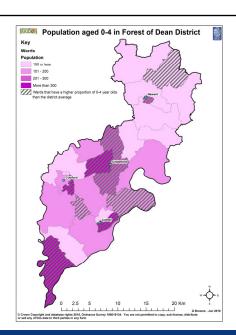
Who lives where?



0-4 year olds

Wards around the towns of Cinderford, Coleford and Lydney as well as the southern ward of the Forest of Dean have:

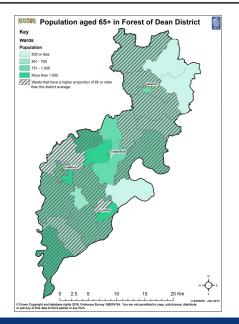
- higher numbers of children aged 0-4 years
- higher proportion of 0-4 year olds than the district average





65 years and over

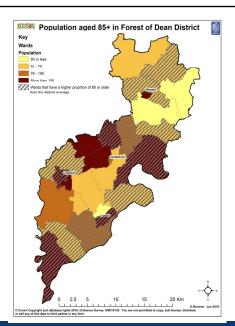
- The wards with higher numbers of people aged 65 years and over are distributed across the Forest of Dean.
- Wards with a higher proportion of people aged 65 years and over are also distributed across the Forest of Dean.





85 years and older

- The wards with higher numbers of people aged 85 years and over are distributed across the Forest of Dean, with wards around the towns.
- Wards with a higher proportion of people aged 85 years and over are also distributed across the Forest of Dean.

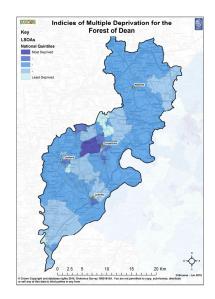




Deprivation

The Index of Multiple Deprivation combines seven domains :

- Income Deprivation
- Employment Deprivation
- Education, Skills and Training Deprivation
- Health Deprivation and Disability
- Crime
- Barriers to Housing and Services
- Living Environment Deprivation (9.3%)

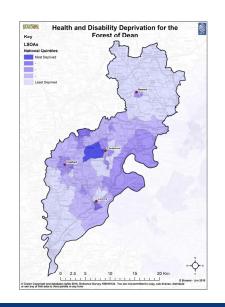




Deprivation – health and disability

This takes into account:

- Years of potential life lost
- · Comparative illness and disability ratio
- Acute morbidity
- Mood and anxiety



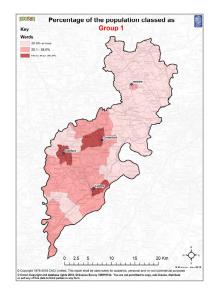


Population segmentation

Wellbeing Acorn is used in the following slides

- Wellbeing Acorn is a tool that combines geography with information such as age, gender, interests, spending habits, and so on that enables the grouping of households with similar characteristics
- It provides an indication of the *likely* health and wellbeing of the population based on modelled data.

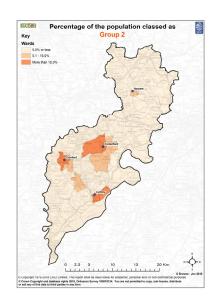




Group 1 are likely to have

- higher levels of illness and potentially make greater use of services due to greater need
- some of the highest levels of smoking
- some of the oldest people in the most deprived neighbourhoods
- Issues around isolation and mental wellbeing





Group 2 are likely to have:

- multiple unhealthy behaviours which could put their health at risk in the future.
- the highest rates of smoking in the country along with some alcohol concerns.



Thank you

